# HUMANIZING OPEN DATA

Understanding our ever evolving communities



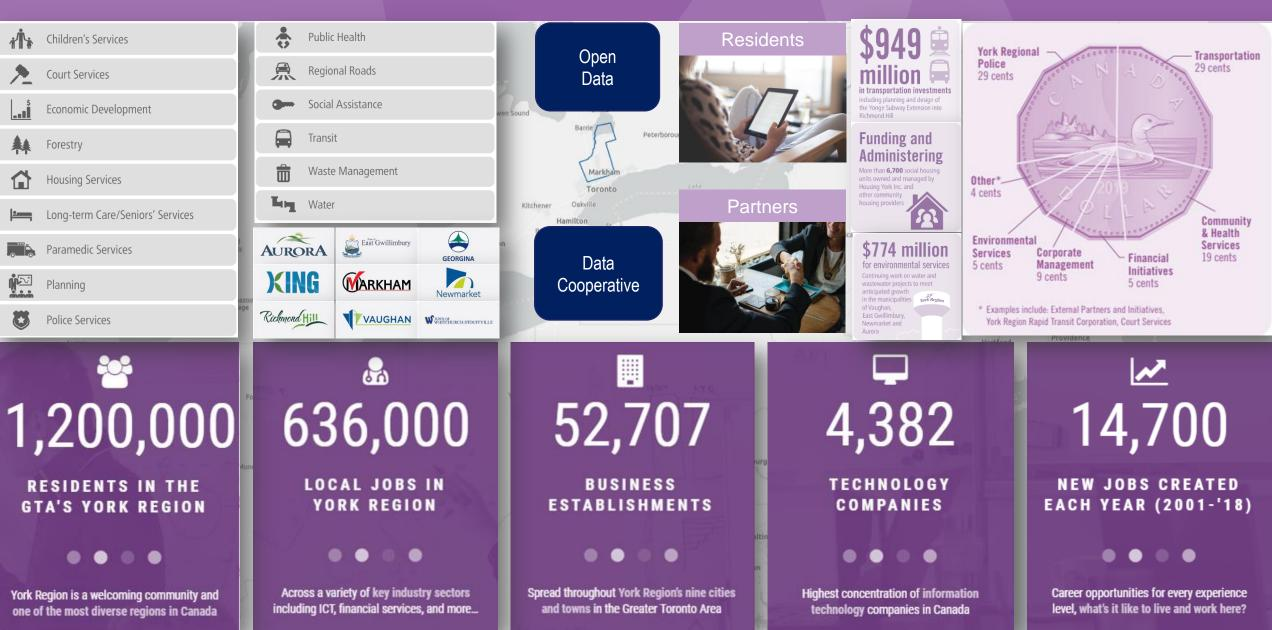
### **ABOUT YORK REGION**

<b>Å</b>	Children's Services
1	Court Services
\$ 	Economic Development
*	Forestry
	Housing Services
<b>!</b>	Long-term Care/Seniors' Services
	Paramedic Services
	Planning
	Police Services

**RESIDENTS IN THE** 

**GTA'S YORK REGION** 

.



# TOGETHER, PUTTING DATA TO WORK


































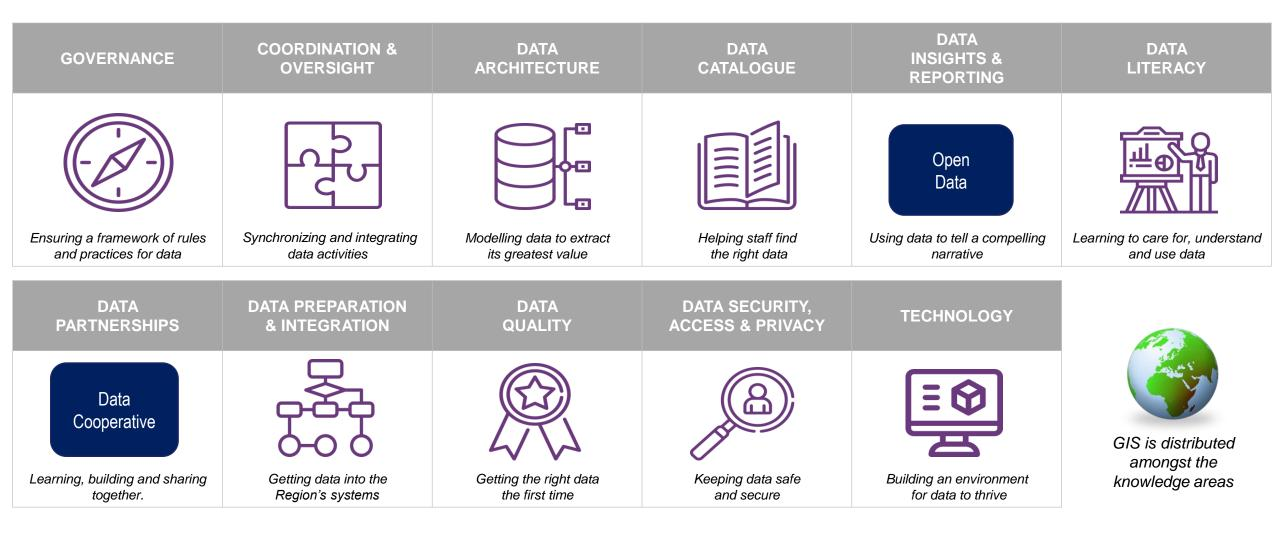




# WE THINK DIFFERENTLY ABOUT GIS



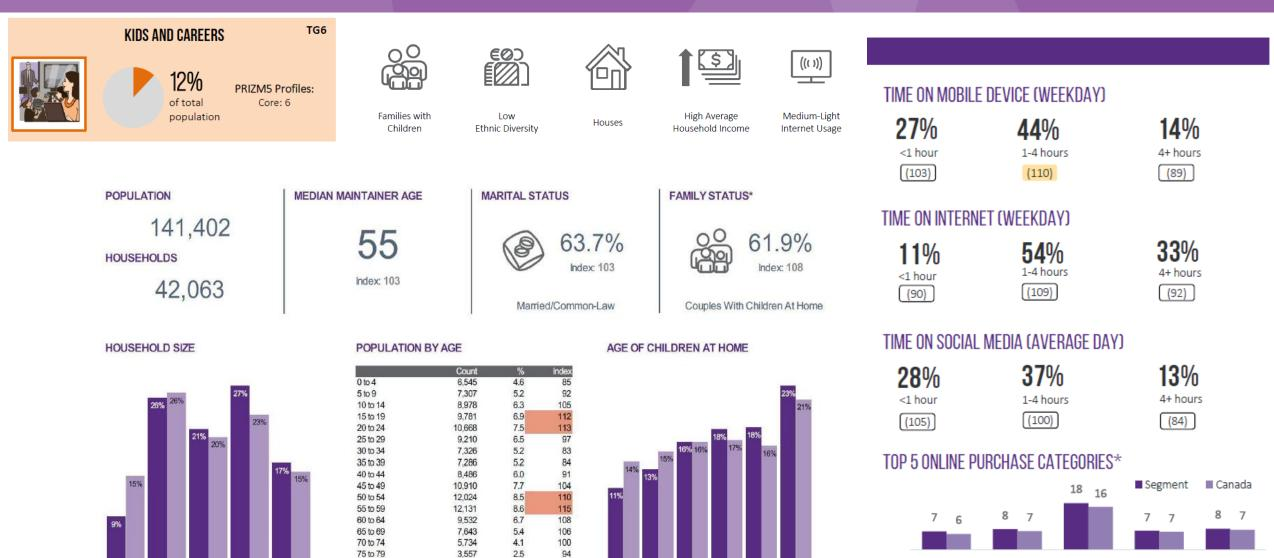
#### DATA, ANALYTICS AND VISUALIZATION SERVICES BRANCH



### **DIVERSE AND CHANGING COMMUNITIES**

80 to 84

85+



1.6

1.4

2.291

1.991

87

81

0 to 4

5 to 9

10 to 14 15 to 19 20 to 24

Target Group EBenchmark

Sports Equipment

HomeFurnishings

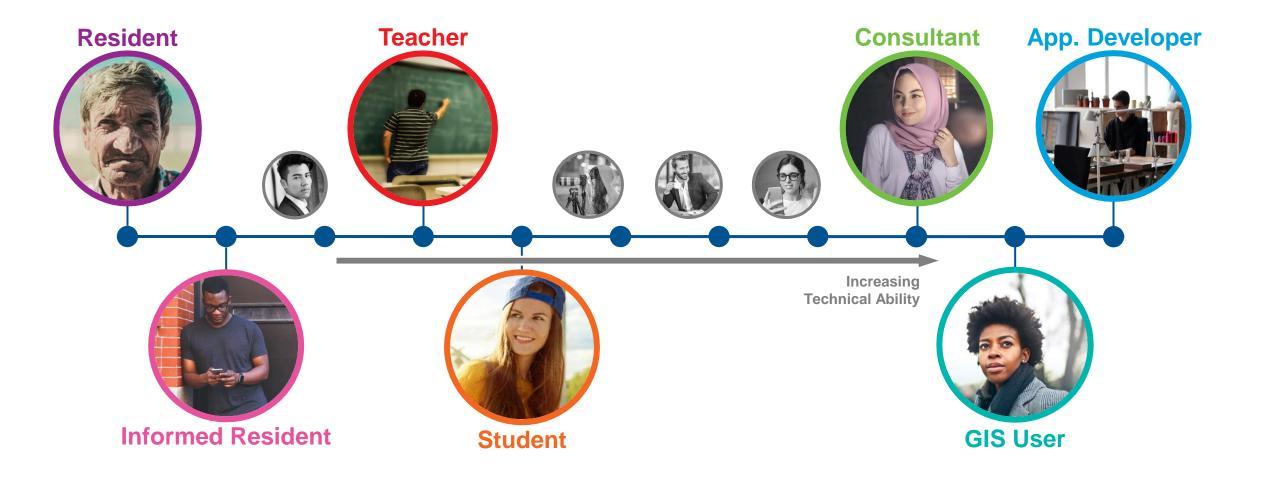
Video Games

Grocen

Travel

1 Person 2 Persons 3 Persons 4 Persons 5+ Persons Target Group Benchmark

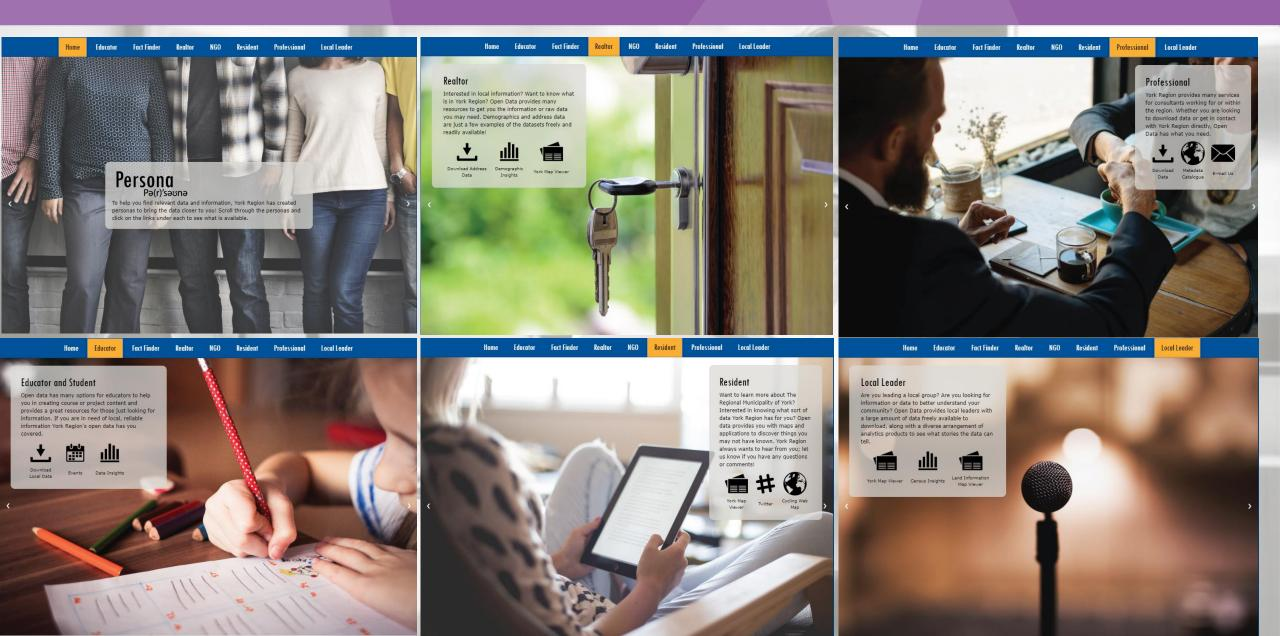
#### **PEOPLE HAVE VARYING NEEDS**



#### MORE THAN AN OPEN DATA PORTAL

York Region Q Search All Events Apps & Maps Initiatives Data Documents Filter Bv 1 - 10 of 193 results > Relevance Capabilities permits downloads (193) Data has an api (73) Profile of Income by Dissemination Area, 2016 Census The Regional Municipality of York | YorkMunicipalGovt Source The Regional Municipality of York (168) This table of Income profile information for dissemination area was downloaded from the City of Markham (16) Statistics Canada website and joined with bndDisseminationArea2016 in DEM. It contains the... York Region, Data, Analytics and Visualization Services Branch (9) Type: Feature Layer Rows: 1.184 Content Type Last Updated: January 16, 2018 Tags: Demographics, Family Income, Population, Society, St... CSV Collection (113) Feature Layer (61) E Data Table (11) Microsoft Excel (7) Profile of Language of Work by Dissemination Area, 2016 Census Feature Service (1) York Region, Data, Analytics and Visualization Services Branch | YorkMunicipalGovt Tags This table of language of work profile information was extracted from the Statistics Canada website. It contains the information gathered during the 2016 Census with respect to the... Government (41) Population (23) Spatial (22) Type: Feature Layer Rows: 1,184 Household (21) Last Updated: November 28, 2017 Tags: Demographics, Population, Society, Statistics Society (20)

#### ENHANCING THE CUSTOMER EXPERIENCE

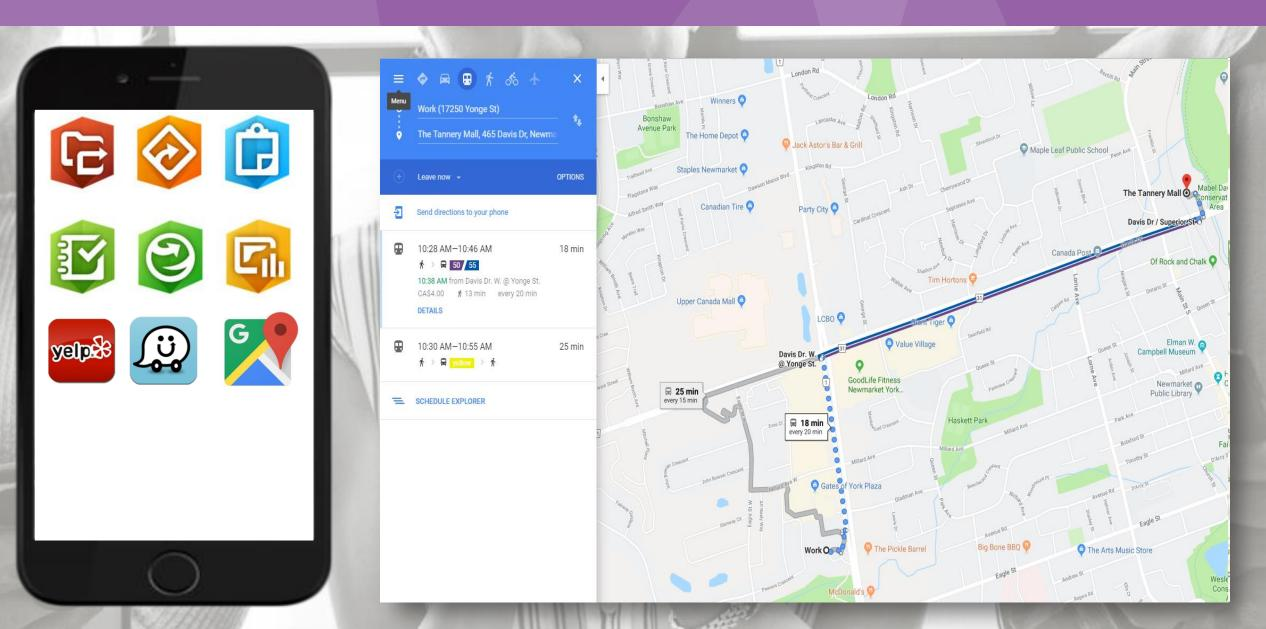


#### TURNING DATA TO INSIGHT



-

### PUTTING DATA WHERE PEOPLES EYES ARE



### ENGAGING THE NEXT GENERATION

42 # of Students

-----

8

# of Teachers

21

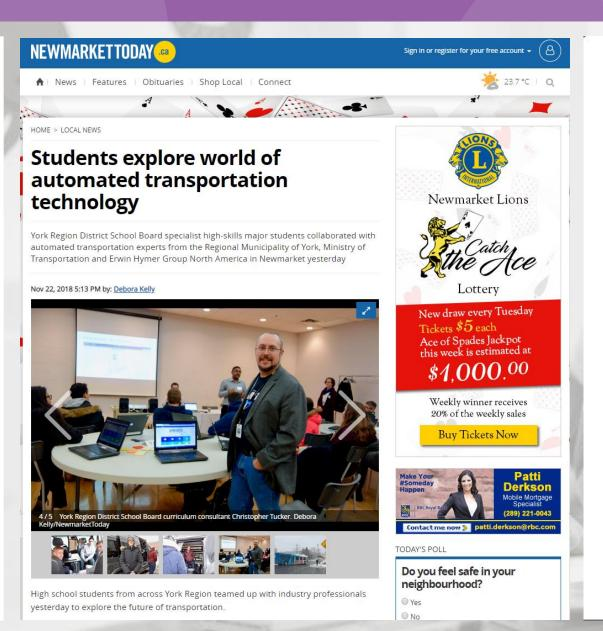
# of YR Staff who contributed to the day

4

# of Industry Professionals (outside the Region)



# of Ideas generated



Work Region 🤣 @YorkRegionGovt



~

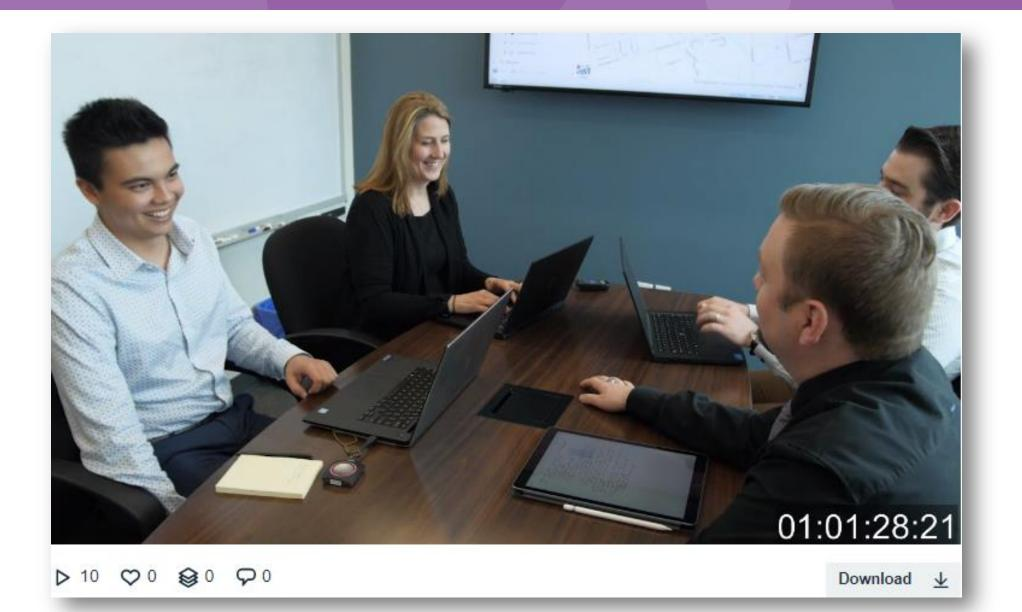
Today @YRDSB students are participating in an Open Data Workshop hosted by York Region. We're presenting on autonomous vehicle technology, demonstrating open data and how it supports communities, and moving on to hands-on activities, including an inside look at a driverless car.



6:48 AM - 21 Nov 2018



#### FILLING THE DATA PIPELINE



# THANK YOU



# ACKNOWLEDGEMENTS

Icons made by Smashicons from www.flaticon.com

Images from pexels.com